

3 JULY 2023

Bramaderos Gold-Copper Project, Southern Ecuador

Limon drilling returns 101m at 4.9g/t AuEq* from 106m

Intersection sits within 185m at 2.85g/t AuEq*

Key Points

- Exceptional results grading up to 31m at 12.9g/t AuEq* outside current Resource and Exploration Target support strategy to establish higher-grade open pit opportunities within a targeted 10Moz project
- Latest outstanding intersections from Limon include:
 - 185m at 2.85g/t AuEq* (2.67g/t gold and 15g/t silver) from 90m in LMDD026, including;
 - 101m at 4.87g/t AuEq* (4.64g/t gold and 18.9g/t silver) from 106m, including
 - 31m at 12.93g/t AuEq* (12.53g/t gold and 32.7g/t silver from 146m)
- LMDD026 is between 15m and 230m from LMDD017 which intersected 177m at 1.1g/t
 AuEq* from 6.8m
- Current interpretations suggest multiple mineralised structural orientations with highergrade shoots at intersections, delivering multiple drill targets
- Several more targets also prioritised for drilling within the broader Limon gold-in-soil anomaly, which measures 1.7km x 700m
- The Brama-Alba initial Mineral Resource estimate is 156Mt at 0.53g/t AuEq*1 for 2.7Moz gold-equivalent. In addition to this is the Bramaderos project Exploration Target of between 3.3Moz and 8.6Moz AuEq within 255 to 360Mt at a grade between 0.40 and 0.74g/t AuEq (see ASX release dated December 13, 2022)

Sunstone Metals Ltd (ASX: STM) is pleased to announce outstanding assays which highlight the potential for a significant increase in the overall size and grade of the Mineral Resource estimate at its Bramaderos project in southern Ecuador.

^{*}The gold equivalent calculation formula is AuEq(g/t) = Au(ppm) + (Ag (ppm)/82). The prices used were US\$1,800/oz gold and US\$22/oz silver. Recoveries are estimated at 90% for gold and 90% for silver from metallurgical studies. In Sunstone's opinion all the elements included in the metal equivalents calculation have reasonable potential to be recovered and sold.

¹ See qualifying statements in the About Sunstone Metals section on page 12



The results provide strong evidence that the Limon target within Bramaderos is a significant high-grade gold-silver discovery with mineralisation extending from surface to depth, and remains open (Figures 1 and 2).

The implications of these results are that Limon has the capability to deliver high-grade gold-silver systems that are likely to be structurally controlled. The high-grade intersections reported today are open for further drilling, and other similar areas nearby have been identified for drilling. The potential upside is assessed to be considerable.

Sunstone Managing Director Malcolm Norris said: "These latest results are a very significant breakthrough with big positive implications for the size, grade and development prospects at Bramaderos.

"Limon is a high-grade orebody with mineralisation extending from surface to at least 250m deep and is open to the east, west, at depth and potentially to the north if the system plunges in that direction. The initial discovery hole LMDD017 intersected 176.7m at 1.1g/t AuEq* from 6.8m. Hole LMDD026 now eclipses that with 185m at 2.85g/t AuEq*, including 31m at 12.93g/t AuEq* and demonstrates the huge potential for the Limon epithermal system.

"The drilling is delivering shallow and substantially higher grades than the existing Bramaderos Mineral Resource estimate and Exploration Target.

"We are seeing multiple close-spaced sub-parallel zones of mineralisation at Limon which appear to have considerable vertical extent. Our broader Limon target is 1.7km long by up to 700m wide and contains multiple gold-in-soil anomalies that require drill testing.

"These results will further grow the resource base at Bramaderos and will underpin development options which may include higher-grade starter pits. They support our view that the Bramaderos Project has every potential to be a 10Moz district with multiple deposits within 4km of one another".

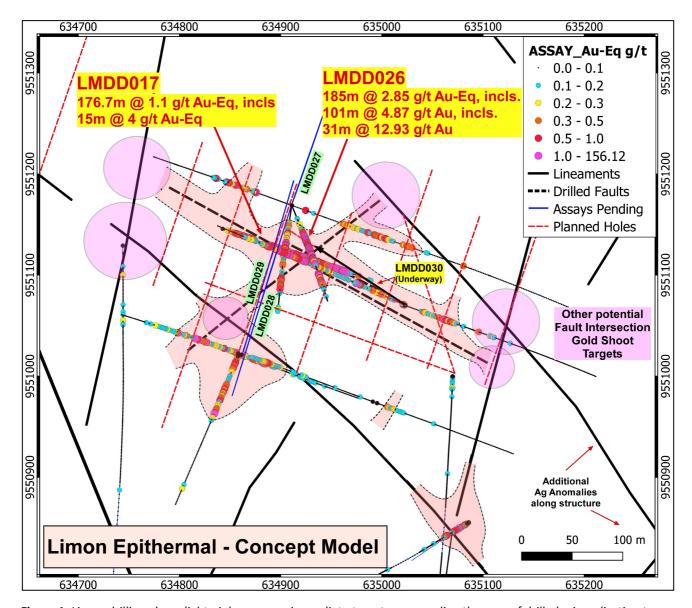


Figure 1: Limon drilling plan – light pink areas are immediate targets surrounding the area of drilled mineralisation to date, and darker pink are additional potential targets at intersections of structures.

The Limon target area is located 2.7km north-east of the Brama-Alba-Melonal gold-copper deposits, which host a porphyry Mineral Resource estimate of 2.7Moz AuEq and an Exploration Target of between 3.3Moz and 8.6Moz AuEq within 255 to 360Mt at a grade between 0.40 and 0.74g/t AuEq (Figure 4; see ASX announcement dated 13 December 2022, and qualifying statements in the 'About Sunstone Metals' section on page 12 of this announcement).

Summary of Results

Mineralisation in LMDD026 comprises wide intervals of epithermal gold-silver-base metal mineralisation classified as 'Intermediate Sulphidation Epithermal (ISE)'. The mineralisation occurs in fault zones and is associated with silicification, sulphidation, and tensional fractures in wallrock in proximity to these mineralised faults. The highest gold-silver grades are associated with fault breccias, lesser hydrothermal



breccias, abundant pyrite, clay alteration, and traces of electrum or telluride and tetrahedrite-tennantite±chalcopyrite. Sphalerite and galena are ubiquitous throughout the Limon epithermal system. Clear epithermal vein textures are observed in the deeper parts of the system, and include cockscomb quartz veins, rare adularia, and pale pink manganese-carbonate rhodochrosite.

Drill hole LMDD026 was drilled to the SSE across the trend of LMDD017 and intersected several discrete intervals of high-grade gold and associated silver, lead, and zinc (Table 1, Figure 2).

Figure 2 shows LMDD026 gold, silver and zinc results down hole across the broad well mineralised 185m intersection, including intervals of higher-grade gold and silver, with clear zoning towards the margins with elevated zinc. Follow-up exploration with be guided by the multiple gold-in-soil and zinc-in-soil anomalies, and other datasets.

LMDD023 drilled towards the WNW to the north of other drill holes. The hole is nearer the edge of soil geochemical anomalies and intersected altered rock and broad lower grade intervals (Table 1).

LMDD024 drilled towards the ESE away from LMDD017. The hole was designed to test a prominent zinc and silver soil anomaly east of LMDD017 and LMDD026 and intersected broad low-grade gold-silver-lead and zinc mineralisation, but with distinct intervals reflecting epithermal domains (Table 1).

LMDD025 drilled towards the ESE in an area on the edge of the gold-in-soil anomaly to the NE of LMDD017 and LMDD026. The hole intersected three intervals of lower grade gold-silver-lead-zinc.

Current interpretations suggest that WNW faults (and potentially some NNE/NE faults) are the most significant controlling structures that influence the geometry of the mineralisation, with mineralising fluids infiltrating through surrounding breccia lithologies which are also well mineralised (Figures 1 and 2).

The geometry and the full lateral and vertical extent of this epithermal system will be further tested with follow-up drilling (Figures 1 and 3), partly guided by the coincident gold, silver, tellurium, zinc, lead and copper soil geochemical anomalies within the 1.7km x 700m Limon target (Figure 3). The vertical extent is considerable based on drilling to date, with much room for lateral and depth extensions of the high-grade epithermal mineralisation.

One drilling rig is currently operating at Limon and has just completed hole LMDD029. It is planned to fast-track the drilling here with 2 drill rigs from late July.

About Bramaderos

The Bramaderos project straddles the Pan American highway (Figure 4), and is close to available hydroelectric power, supporting the economics of potential development opportunities. Ecuador sources 93% of its power from renewables and is ideally placed to participate in the global demand for clean energy sourced metals. The project is also supported by nearby commercial airports and significant cities (Loja, population 200,000) and has strong community support.

Table 1: Summary of mineralised epithermal intersections in Limon drill holes LMDD017 to 026. AuEq is calculated using gold and silver only, there is no contribution from base metals.

Drill Hole	EOH (m)	From (m)	To (m)	Interval (m)	AuEq (g/t)	Au (g/t)	Ag (g/t)	Zn (%)
LMDD017	214.92	6.8	183.5	176.7	1.09	0.97	10.1	0.20
	incl.	81.2	96.2	15.0	4.00	3.91	7.69	0.34
	incl.	81.2	82.9	1.7	22.28	22.20	6.8	0.09
	and	157.5	183.5	26.0	2.46	2.02	36.2	0.14
LMDD018	207.19	0.0	18.5	18.5	0.42	0.40	1.6	1.23
		42.0	50.0	8.0	0.57	0.55	1.9	0.06
		77.5	80.4	2.9	0.93	0.92	1.0	0.01
LMDD019	222.70	0.0	2.0	2.0	0.45	0.45	0.3	0.00
		50.0	59.9	9.9	0.17	0.16	0.9	0.00
	incl.	56.3	59.9	3.7	0.26	0.24	1.3	0.01
		95.7	107.8	12.1	0.38	0.38	0.4	0.01
	incl.	102.9	104.6	1.6	1.13	1.12	0.4	0.01
LMDD020	948.99	26.0	32.0	6.0	0.21	0.18	2.4	0.54
		665.1	666.2	1.2	0.17	0.06	8.9	0.04
		788.0	790.0	2.0	0.12	0.12	0.2	0.00
		902.8	904.8	2.0	0.16	0.16	0.3	0.00
LMDD021	263.44	40.0	206.0	166.0	0.35	0.30	3.9	0.18
	incl.	40.0	127.0	87.0	0.43	0.37	4.8	0.24
	incl.	88.8	105.0	16.2	0.96	0.86	8.1	0.43
	incl.	90.5	101.0	10.5	1.09	0.99	8.5	0.64
	and	175.8	206.0	30.2	0.47	0.40	5.9	0.21
	incl.	177.8	183.5	5.7	0.81	0.69	10.2	0.05
		255.1	259.3	4.2	0.25	0.25	0.1	0.00
LMDD022	291.25	0.0	249.5	249.5	0.32	0.26	5.1	0.42
	incl.	0.0	4.0	4.0	0.55	0.39	13.2	0.34
	and	74.4	75.1	0.7	2.24	2.19	4.0	0.05
	and	129.5	221.5	92.0	0.61	0.52	7.4	0.29
	incl.	153.7	167.0	13.3	1.29	1.04	20.1	0.15
	and	176.2	184.0	7.8	1.30	1.15	12.1	0.29
LMDD023	208.81	52.0	119.0	67.0	0.25	0.22	2.9	0.08
	incl.	52.0	58.0	6.0	0.79	0.78	0.9	0.01
	and	93.0	99.0	6.0	0.59	0.44	12.2	0.06
	and	113.0	119.0	6.0	0.31	0.26	4.5	0.31
LMDD024	306.77	0.0	77.0	77.0	0.09	0.05	3.0	0.44
	incl.	59.0	77.0	18.0	0.49	0.44	4.2	0.14
	incl.	59.0	63.5	4.5	0.88	0.77	8.9	0.42
		115	125	10.0	0.10	0.04	5.07	0.76
		134.5	141.6	7.1	0.13	0.05	6.6	1.28
LMDD025	335.34	16.0	18.0	2.0	0.84	0.83	0.6	0.04
		60.5	119.0	58.6	0.28	0.15	10.4	0.59
	incl.	92.5	117.0	24.6	0.39	0.26	10.8	0.92



		135.0	148.0	13.0	0.29	0.22	5.6	1.02
LMDD026	334.30	90.0	275.0	185.0	2.85	2.67	15.0	0.50
	incl.	106.0	207.0	101.0	4.88	4.65	18.9	0.14
	incl.	146.0	177.0	31.0	12.93	12.53	32.7	0.16
		203.0	207.0	4.0	3.45	3.21	20.0	0.00

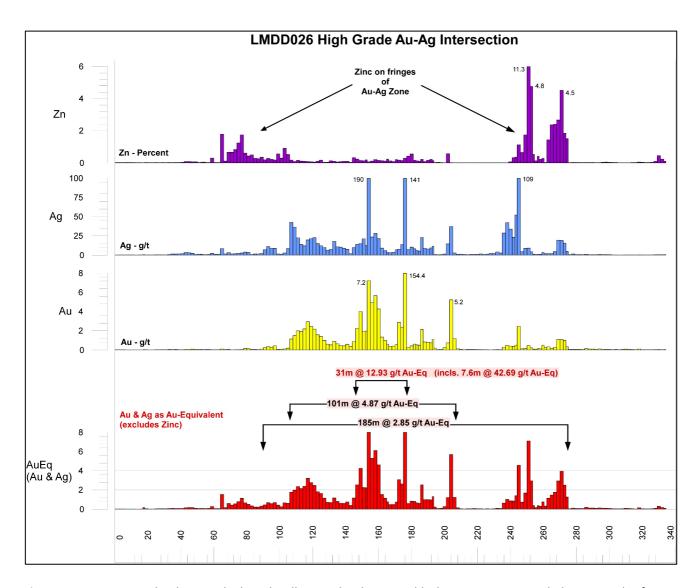


Figure 2: LMDD026 results showing the broad well mineralised 185m gold-silver intersection, including intervals of higher-grade gold and silver, with clear zoning towards the margins with elevated zinc. Follow-up exploration with be guided by gold-in-soil and zinc-in-soil anomalies, and other datasets.



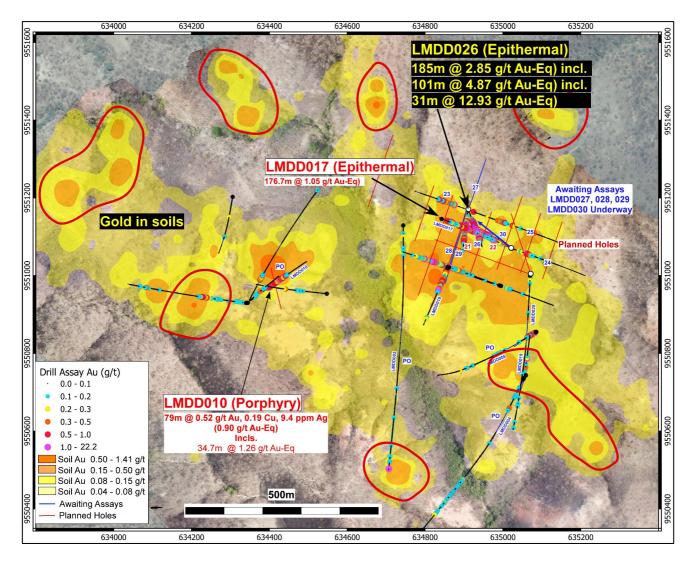


Figure 3: Limon gold in soils map showing extensive anomalous gold over an area of 1.7km x 700m. Red lines show planned follow-up drilling to extend the multiple high-grade zones in LMDD017 - 026. Several other areas of gold (+/-zinc) anomalism (circled in red) represent robust targets and will be drill tested over the coming months.



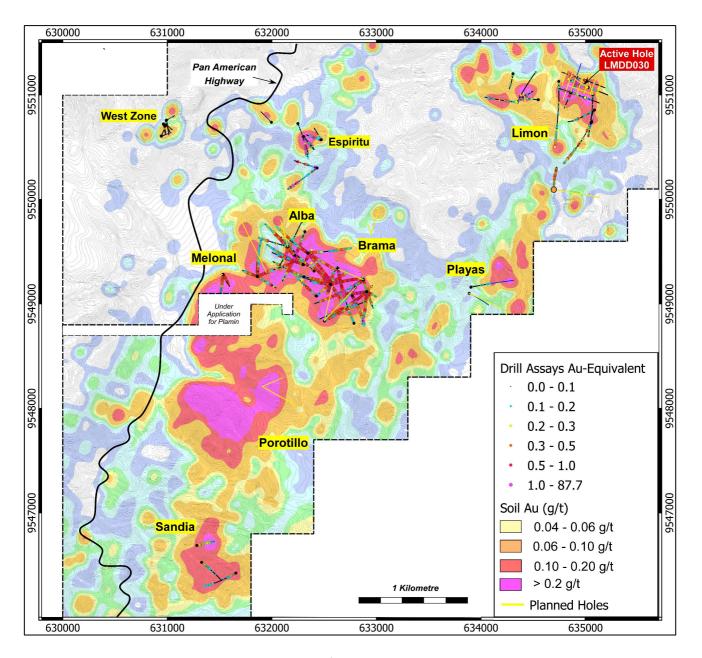


Figure 4: Bramaderos concession showing the location of Limon and other gold-copper porphyry targets in yellow. The background image is gold-in-soil highlighting the potential scale increase to be delivered with more drilling at Bramaderos across multiple targets. Drilling is now underway at Limon.





Figure 5: Location of Sunstone's Bramaderos and El Palmar projects, Ecuador.



Table 2: Limon drill hole location details for LMDD001 – 030. LMDD001 to 020 have been located with Differential GPS.

Drill Hole Number	Easting (PSAD56)	Northing (PSAD56)	RL (m)	Dip (degrees)	Azimuth (PSAD56 Grid) (degrees)	EOH (m)
LMDD001	634344.502	9550929.943	904.027	-44	31.02	490.60
LMDD002	634744.040	9551129.151	844.407	-45	178	893.58
LMDD003	635059.042	9550743.466	880.733	-68	202	130.48
LMDD004	635051.913	9550732.873	880.722	-68	202	1063.78
LMDD005	635084.329	9550854.285	901.025	-77	244	289.65
LMDD006	635085.843	9550855.193	900.928	-77	242	1212.62
LMDD007	634700.442	9550094.135	879.691	-77	350	1015.71
LMDD008	634305.673	9551202.667	868.708	-70	188	455.33
LMDD009	634340.227	9550929.673	903.721	-45	275	414.89
LMDD010	634343.957	9550930.009	903.910	-45	50	254.72
LMDD011	634547.464	9550953.480	861.726	-53	275	308.32
LMDD012	634858.025	9551022.573	873.276	-45	290	178.08
LMDD013	634861.482	9551021.221	873.304	-45	110	178.65
LMDD014	634991.086	9550974.777	897.279	-45	290	183.51
LMDD015	634995.263	9550973.346	897.474	-45	110	201.02
LMDD016	634343.617	9550930.052	903.500	-65	45	260.64
LMDD017	634842.736	9551145.726	863.192	-45	110	214.92
LMDD018	634857.848	9551019.696	873.208	-40	202	207.19
LMDD019	635053.141	9550735.753	880.426	-60	9	222.70
LMDD020	635070.003	9550999.845	897.844	-66	182	948.99
LMDD021	634911	9551169	904	-65	188	263.44
LMDD022	635023	9551070	922	-45	295	291.25
LMDD023	634911	9551169	904	-45	290	208.81
LMDD024	635023	9551070	922	-50	110	306.77
LMDD025	634911	9551169	904	-30	110	335.34
LMDD026	634911	9551169	904	-73	157	334.30
LMDD027	634911	9551169	904	-35	19	170.83
LMDD028	634911	9551169	904	-40	199	271.08
LMDD029	634859	9551025	882	-50	19	277.59
LMDD030	635023	9551070	922	-70	303	In progress



For further information, please visit www.sunstonemetals.com.au

Mr Malcolm Norris Managing Director Sunstone Metals Ltd

Tel: 07 3368 9888

Email: mnorris@sunstonemetals.com.au

Media:

Paul Armstrong Read Corporate +61 8 9388 1474



About Sunstone Metals

Sunstone has an advanced portfolio of exploration and development projects in Ecuador and Scandinavia. The portfolio comprises:

1. The Bramaderos Gold-Copper Project where Sunstone owns an 87.5% interest, and SolGold Canada, Inc. (formerly Cornerstone Capital Resources) a subsidiary of SolGold, holding 12.5% (loan carried through to start of commercial production) (see ASX announcement dated 10th April 2017, 28th August 2019, and 7 January 2020). The Bramaderos gold-copper project is located in Loja province, southern Ecuador, and is highly prospective for the discovery of large porphyry gold-copper systems, and high-grade epithermal gold systems. The Bramaderos concession is host to multiple fertile mineralised systems with significant discovery potential.

The Brama-Alba deposit, within the Bramaderos concession contains an initial Mineral Resource estimate of 156Mt at 0.53g/t AuEq for 2.7Moz gold-equivalent*. In addition to this is the Bramaderos project Exploration Target of between 3.3Moz and 8.6Moz AuEq within 255 to 360Mt at a grade between 0.40 and 0.74g/t AuEq (see ASX release dated December 13, 2022).

JORC Classification	Tonnage (Mt)	Au (g/t)	Cu (%)	Ag (g/t)	AuEq (g/t)	AuEq (Mozs)
Indicated	9	0.38	0.09	1.1	0.53	0.2
Inferred	147	0.35	0.11	1.3	0.53	2.5
Total	156	0.35	0.11	1.3	0.53	2.7

The company confirms that it is not aware of any new information or data that materially affects the information included in the original market announcement for the Mineral Resource estimate and Exploration Target referred to above and, that all material assumptions and technical parameters underpinning the estimates continue to apply and have not materially changed. The company confirms that the form and context in which the Competent Person's findings are presented have not been materially modified from the original market announcement.

The potential quantity and grade of the Exploration Target is conceptual in nature. There has been insufficient exploration to estimate a Mineral Resource for the target area reported. It is uncertain if further exploration will result in the estimation of a Mineral Resource.

*The gold equivalent calculation formula is AuEq(g/t) = (Au grade x Au price x Au recov / 31.1035) + (Ag grade x Ag price x Ag recov / 31.1035) + (Cu grade x Cu price x Cu recov / 100)) / (Au price x Au recov / 31.1035). The prices used were US\$1,800/oz gold and US\$9,500/t copper and US\$22/oz silver. Recoveries are estimated at 89% for gold, 85% for copper, and 60% for silver based on metallurgical studies. In Sunstone's opinion all the elements included in the metal equivalents calculation have reasonable potential to be recovered and sold.

2. The El Palmar Copper-Gold Project where Sunstone holds 70% of the highly prospective 800ha El Palmar gold-copper porphyry project in Ecuador. Sunstone can acquire 100% through a Staged Acquisition Agreement. A Staged Acquisition Agreement to acquire the nearby Verde Chico Project has also been signed. The El Palmar and Verde Chico gold-copper projects are located in Imbabura province, northern Ecuador, within the same geological belt that includes the giant Alpala, Tandayama-America and Llurimagua porphyry copper-gold and copper-molybdenum deposits.



Competent Persons Statement

The information in this report that relates to exploration results is based upon information reviewed by Dr Bruce Rohrlach who is a Member of the Australasian Institute of Mining and Metallurgy. Dr Rohrlach is a full-time employee of Sunstone Metals Ltd and has sufficient experience which is relevant to the style of mineralisation and type of deposit under consideration and to the activity which he is undertaking to qualify as a Competent Person as defined in the 2012 Edition of the "Australasian Code for Reporting of Exploration Results, Mineral Resources and Ore Reserves". Dr Rohrlach consents to the inclusion in the report of the matters based on his information in the form and context in which it appears.

Mr Malcolm Norris, Managing Director of Sunstone Metals Ltd., has authorised this announcement to be lodged with the ASX.



- ASX ANNOUNCEMENT -

TABLE 1 – Section 1: Sampling Techniques and Data

Criteria	JORC Code explanation	Commentary
Sampling techniques	 Nature and quality of sampling (e.g. cut channels, random chips, or specific specialised industry standard measurement tools appropriate to the minerals under investigation, such as downhole gamma sondes, or handheld XRF instruments, etc.). These examples should not be taken as limiting the broad meaning of sampling. Include reference to measures taken to ensure sample representivity and the appropriate calibration of any measurement tools or systems used. 	The results announced here are from diamond drilling samples. The drill core sampling was carried out using half core, generally at 1-2m intervals. Core recovery was good, and core aligned prior to splitting.
	• Aspects of the determination of mineralisation that are Material to the Public Report. In cases where 'industry standard' work has been done this would be relatively simple (e.g. 'reverse circulation drilling was used to obtain 1 m samples from which 3 kg was pulverised to produce a 30 g charge for fire assay'). In other cases, more explanation may be required, such as where there is coarse gold that has inherent sampling problems. Unusual commodities or mineralisation types (e.g. submarine nodules) may warrant disclosure of detailed information.	Diamond drilling, rock chip and channel sampling points have been guided by geological mapping. The drill samples from Limon were dried, crushed to 70% passing 2mm, Split 1000g and pulverised to 85% passing 75microns. A 20g portion of this sample was used for multi-element analysis (IMS-230) and a 30g sample for Fire Assay Au (FAS-111).
Drilling techniques	Drill type (eg core, reverse circulation, open-hole hammer, rotary air blast, auger, Bangka, sonic, etc) and details (e.g. core diameter, triple or standard tube, depth of diamond tails, face-sampling bit or other type, whether core is oriented and if so, by what method, etc).	• Current drilling by Sunstone is diamond core drilling and has drilled to various depths up to 720m. The diamond core was drilled delivering either HTW (70.9mm) or NTW (56mm) core. Drill core is oriented using a Reflex ACT II tool for bottom of hole.
Drill sample recovery	Method of recording and assessing core and chip sample recoveries and results assessed.	Diamond core recovery data for the Limon drilling was measured for each drill run and captured in a digital logging software package. The data has been reviewed and core recovery was approximately 100% throughout.
	Measures taken to maximise sample recovery and ensure representative nature of the samples.	Core recovery at Limon was good, no extra measures were taken to maximise sample recovery.
	Whether a relationship exists between sample recovery and grade and whether sample bias may have occurred due to preferential loss/gain of fine/coarse material.	 No relationship between sample recovery and grade has been established.
Logging	Whether core and chip samples have been geologically and geotechnically logged to a level of detail to support appropriate Mineral Resource estimation, mining studies and metallurgical studies.	Drill samples, trench samples and rock chips were logged for lithology, weathering, structure, mineralogy, mineralisation, colour, and other features. Logging and sampling were carried out according to Sunstone's internal protocols and QAQC procedures which comply with industry standards.
	Whether logging is qualitative or quantitative in nature. Core (or costean, channel, etc.) photography.	Drill samples, and trench and rock chip samples are logged for lithology, weathering, structure, mineralogy, mineralisation, colour, and other features.
	The total length and percentage of the relevant intersections logged.	• The drill holes and trenches are logged in full, from start to finish of the excavation.
Sub-sampling techniques and sample preparation	If core, whether cut or sawn and whether quarter, half or all core taken.	• Half core was used to provide the samples that were submitted for assay. Quarter core samples were taken ~1 in every 28 samples for duplicate sampling. The remaining core is left in the core trays.
1	• If non-core, whether riffled, tube sampled, rotary split, etc. and whether sampled wet or dry.	• N/A.
	For all sample types, the nature, quality and appropriateness of the sample preparation technique.	Surface and drill core samples from Limon were sent to the LAC y Asociados Cia. Ltda. Sample Preparation Facility in Cuenca, Ecuador for sample preparation. The standard sample preparation for drill core samples (Code PRP-910) is: Drying the sample, crushing to size



— ASX ANNOUNCEMENT —

Criteria	JORC Code explanation	Commentary
	Quality control procedures adopted for all sub-sampling stages to maximise representivity of samples.	fraction 70% <2mm and splitting the sample to a 250g portion by riffle or Boyd rotary splitter. The 250g sample is then pulverised to >85% passing 75 microns and then split into two 50g pulp samples. Then one of the pulp samples was sent to the MS Analytical Laboratory in Vancouver (Unit 1, 20120 102nd Avenue, Langley, BC V1M 4B4, Canada) for gold and base metal analysis. • The sample preparation is carried out according to industry standard practices using highly appropriate sample preparation techniques. • Sunstone used an industry standard QAQC programme involving Certified Reference Materials "standards" and blank samples, which were introduced in the assay batches. • Standards (Certified Reference Materials) or analytical blanks were submitted at a rate of 1 in 28 samples. Field duplicates were also taken at a rate of approximately 1 in 28 samples. • The check or duplicate assay results are reported along with the sample assay values in the final analysis report.
	Measures taken to ensure that the sampling is representative of the in-situ material collected, including for instance results for field duplicate/second-half sampling.	 For diamond core, the routine sample procedure is to always take the half/quarter core to the right of the orientation line (looking down hole) or the cut line (in cases where the orientation line was not reliable). Once assay results are received the results from duplicate samples are compared with the corresponding routine sample to ascertain whether the sampling is representative.
	Whether sample sizes are appropriate to the grain size of the material being sampled.	• Sample sizes are considered to be appropriate for the style of sampling undertaken and the grainsize of the material, and correctly represent the style and type of mineralisation at the exploration stage.
Quality of assay data and laboratory tests	The nature, quality and appropriateness of the assaying and laboratory procedures used and whether the technique is considered partial or total.	 Sunstone uses a fire assay gold technique for Au assays (FAS-111) and a four acid multi element technique (IMS-230) for a suite of 48 elements. FAS-111 involves Au by Fire Assay on a 30-gram aliquot, fusion and atomic absorption spectroscopy (AAS) at trace levels. IMS-20 is considered a near total 4 acid technique using a 20g aliquot followed by multi-element analysis by ICP-AES/MS at ultra-trace levels. This analysis technique is considered suitable for this style of mineralisation.
	 For geophysical tools, spectrometers, handheld XRF instruments, etc., the parameters used in determining the analysis including instrument make and model, reading times, calibrations factors applied and their derivation, etc. 	 Handheld XRF data, together with detailed geological logging, are used as a guide to areas of potential mineralisation and samples from these areas are sent for laboratory analysis as described above.
	Nature of quality control procedures adopted (e.g. standards, blanks, duplicates, external laboratory checks) and whether acceptable levels of accuracy (i.e. lack of bias) and precision have been established.	 Standards, blanks and duplicates are inserted ~1/28 samples. The values of the standards range from low to high grade and are considered appropriate to monitor performance of values near cut-off and near the mean grade of the deposit. The check sampling results are monitored, and performance issues are communicated to the laboratory if necessary.
	The verification of significant intersections by either independent or alternative company personnel.	Procedure checks have been completed by the Competent Person for exploration results for this announcement.



— ASX ANNOUNCEMENT ——

Criteria	JORC Code explanation	Commentary		
Verification of	The use of twinned holes.	Twin holes have not been drilled in these areas.		
sampling and assaying	Documentation of primary data, data entry procedures, data verification, data storage (physical and electronic) protocols.	Sunstone sampling data were imported and validated using Excel.		
	Discuss any adjustment to assay data.	Assay data were not adjusted. Core loss intervals are assigned assay values of zero where present.		
Location of data points	Accuracy and quality of surveys used to locate drill holes (collar and down-hole surveys), trenches, mine workings and other locations used in Mineral Resource estimation.	samples measured along the length of the trench.		
	Specification of the grid system used.	Ecuador projection parameters:		
		Parameter Value		
		Reference Ellipsoid International 1924		
		Semi Major Axis		
		Inverse Flattening (1/f)		
		Type of Projection UTM Zone -17S (Datum PSAD56)		
		Central Meridian: -81.0000		
		Latitude of Origin 0.0000		
		Scale on Central Meridian 0.9996		
		False Northing 10000000		
		False Easting 500000		
	Quality and adequacy of topographic control.	The topographic control was compared against published maps and satellite imagery and found to be good quality.		
Data spacing and distribution	• Data spacing for reporting of Exploration Results. • The drill core samples were drill holes from the Limon to			
alouibation	Whether the data spacing, and distribution is sufficient to establish the degree of geological and grade continuity appropriate for the Mineral Resource and Ore Reserve estimation procedure(s) and classifications applied.	The data from these samples does not contribute to any resource estimate nor implies any grade continuity.		
	Whether sample compositing has been applied.	No sample compositing was done.		
Orientation of data in relation to geological structure	Whether the orientation of sampling achieves unbiased sampling of possible structures and the extent to which this is known, considering the deposit type.	 Drilling orientations were appropriate for the interpreted geology providing representative samples. Trench orientations and rock chip locations were appropriate for the interpreted geology providing representative samples. 		
	• If the relationship between the drilling orientation and the orientation of key mineralised structures is considered to have introduced a sampling bias, this should be assessed and reported if material.			
Sample security	The measures taken to ensure sample security.	 Sunstone sampling procedures indicate individual samples were given due attention. Sample security was managed through sealed individual samples and sealed bags of multiple samples for secure delivery to the laboratory by permanent staff of the joint venture. MS Analytical is an internationally accredited laboratory that has all its internal procedures heavily scrutinised in order to maintain their accreditation. MS 		



Criteria	JORC Code explanation	Commentary
		Analytical is accredited to ISO/IEC 17025 2005 Accredited Methods.
Audits or reviews	The results of any audits or reviews of sampling techniques and data.	 Sunstone's sampling techniques and data have been audited multiple times by independent mining consultants during various project assessments. These audits have concluded that the sampling techniques and data management are to industry standards. All historical data has been validated to the best degree possible and migrated into a database.

TABLE 1 – Section 2: Exploration Results

Criteria	JORC Code explanation	Commentary
Mineral tenement and land tenure status	Type, reference name/number, location and ownership including agreements or material issues with third parties such as joint ventures, partnerships, overriding royalties, native title interests, historical sites, wilderness or national park and environmental settings.	• The Bramaderos Exploration Concession is located in the Loja Province of southern Ecuador. The concession was granted to La Plata Minerales S.A. ("PLAMIN") in January 2017. PLAMIN is a subsidiary of Sunstone Metals Ltd. The concession is subject to a Joint Venture between SolGold Canada Inc. (12.5%) and Sunstone Metals Ltd. (87.5%). There are no declared wilderness areas or national parks within or adjoining the concession area. There are no established native title interests.
	The security of the tenure held at the time of reporting along with any known impediments to obtaining a licence to operate in the area.	The Bramaderos Exploration Concession was granted to La Plata Minerales S.A. ("PLAMIN") in January 2017. PLAMIN is now a subsidiary of Sunstone Metals Ltd. The Bramaderos Concession is subject to a Joint Venture between Sunstone Metals and SolGold. Sunstone has an 87.5% interest in the JV. SolGold's 12.5% interest is loan carried.
Exploration done by other parties	Acknowledgment and appraisal of exploration by other parties.	• The historic exploration at Bramaderos was completed by various groups over the period 1970-1984, 2001-2002 and 2004-2007. Most of the readily available historic data has been acquired and compiled into databases and a GIS project. Exploration by other parties has included stream sediment surveys, geological mapping, rock chip sampling (888 samples) and grid-based soil sampling (1324 samples), trenching and channel sampling (17 trenches), ground magnetic surveys (31 line kilometres), electrical IP surveys and diamond drilling (10426m).
Geology	Deposit type, geological setting and style of mineralisation.	The deposit style being explored for includes intrusion- related and stockwork hosted porphyry Au-Cu systems plus epithermal gold-silver-polymetallic veins. The setting at Limon is a volcanic arc setting of Cretaceous age intrusions.
Drill hole Information	A summary of all information material to the understanding of the exploration results including a tabulation of the following information for all Material drill holes: a. easting and northing of the drill hole collar b. elevation or RL (Reduced Level – elevation above sea level in metres) of the drill hole collar c. dip and azimuth of the hole d. down hole length and interception depth e. hole length.	 Details of the samples discussed in this announcement are in the body of the text. See Figures 1-3 for the location of soil sampling and drilling activities at Limon, and nearby areas.
	If the exclusion of this information is justified on the basis that the information is not Material and this exclusion does not detract from the understanding of the report, the Competent Person should clearly	Information included in announcement.



- ASX ANNOUNCEMENT -

Criteria	JORC Code explanation	Commentary
	explain why this is the case.	
Data aggregation methods	In reporting Exploration Results, weighting averaging techniques, maximum and/or minimum grade truncations (e.g. cutting of high grades) and cut-off grades are usually Material and should be stated.	 Weighted averages were calculated over reported intervals according to sample length. No grade cut-offs were applied.
	Where aggregate intercepts incorporate short lengths of high-grade results and longer lengths of low-grade results, the procedure used for such aggregation should be stated and some typical examples of such aggregations should be shown in detail.	No aggregating of intervals undertaken at this stage.
	The assumptions used for any reporting of metal equivalent values should be clearly stated.	Preliminary metallurgical studies are indicating a standard grind with a flotation circuit. Stage one will recover copper and the majority of gold as a saleable concentrate. Stage two is a finer grind with a cyanide leach for gold on site. Current, overall estimated recoveries for the combined process are 86% for copper and 89% for gold.
Relationship between mineralisation widths and intercept lengths	 If the geometry of the mineralisation with respect to the drill-hole angle is known, its nature should be reported. If it is not known and only the down hole lengths are reported, there should be a clear statement to this effect (e.g. 'down hole length, true width not known'). 	 Figures 1-3 show the interpreted strike orientation of the mineralised lodes based on mapping and interpretation of detailed magnetic data. True widths of mineralised lodes are not known at this stage.
Diagrams	• Appropriate maps and sections (with scales) and tabulations of intercepts should be included for any significant discovery being reported. These should include, but not be limited to a plan view of drill hole collar locations and appropriate sectional views.	See Figures 1-3 for maps showing distribution of samples.
Balanced reporting	Where comprehensive reporting of all Exploration Results is not practicable, representative reporting of both low and high grades and/or widths should be practiced to avoid misleading reporting of Exploration Results.	Figures 1-3 show the current interpretations of geology.
Other substantive exploration data	Other exploration data, if meaningful and material, should be reported) including (but not limited to): geological observations; geophysical survey results; geochemical survey results; bulk samples – size and method of treatment; metallurgical test results; bulk density, groundwater, geotechnical and rock characteristics; potential deleterious or contaminating substances.	Figures 1-3 above show various datasets that are being used to identify target areas and to guide current and future drilling.
Further work	 The nature and scale of planned further work (e.g. tests for lateral extensions or depth extensions or large-scale step-out drilling). Diagrams clearly highlighting the areas of possible extensions, including the main geological interpretations and future drilling areas, provided this information is not commercially sensitive. 	 The planned exploration program is outlined in the announcement. See Figures 1-3 which show areas for further exploration.