

18 JANUARY 2023

# <u>Bramaderos Gold-Copper Project, Southern Ecuador</u>

# Limon gold-copper porphyry discovery delivers 79m at 0.9g/t AuEq\* from 90m

Outstanding result highlights scope to significantly increase the size, grade and overall potential of Bramaderos

# **Key Points**

- Drilling at the Limon target, within the Bramaderos Project, has intersected a wellmineralised gold-copper porphyry system
- The discovery reinforces the concept of multiple gold-copper porphyry systems within the Bramaderos concession and highlights the potential for significant growth of Mineral Resources at higher grades
- Significant results include:
  - 79m at 0.90g/t AuEq\* (0.52g/t gold, 0.19% copper, 9.4g/t silver), from 90m in LMDD010, including
    - 34.7m at 1.26g/t AuEq\* (0.77g/t gold, 0.24% copper, 14.1g/t silver), from 94m
- The drilling results are down plunge from a surface trench that delivered 97.6m at 1.08g/t AuEq\* (0.71g/t gold, 0.23% copper, 1.1g/t silver)
- The Limon target area is very large measuring 1.5km x 1km based on surface alteration and anomalous metal distribution, and is located 2.7km from the Brama-Alba resource
- The Brama-Alba initial Mineral Resource estimate is 156Mt at 0.53g/t AuEq for 2.7Moz gold-equivalent. In addition to this is the Bramaderos project Exploration Target of between 3.3Moz and 8.6Moz AuEq within 255 to 360Mt at a grade between 0.40 and 0.74g/t AuEq (see ASX release dated December 13, 2022)
- With further drilling, Limon is expected to contribute to conversion of a proportion of this Exploration Target to Mineral Resources; Exploration drilling is ongoing at Limon
- Several other targets to be drilled in the Bramaderos concession over coming months
- "The Limon discovery could have a potentially substantial impact on the total resource, the overall grade and the upfront development options at Bramaderos." – Sunstone MD Malcolm Norris

<sup>\*</sup>The gold equivalent calculation formula is  $AuEq(g/t) = Au(ppm) + (Ag(ppm) \times 0.0082) + (Cu(%) \times 1.5862)$ . The prices used were US\$1,770/oz gold and US\$9,750/t copper, and A\$:US\$0.70. Recoveries are estimated at 89% for gold, 86% for copper, and 60% for silver from metallurgical studies from Bramaderos. In Sunstone's opinion all the elements included in the metal equivalents calculation have reasonable potential to be recovered and sold.



Sunstone Metals Ltd (ASX: STM) is pleased to announce the discovery from drilling undertaken in December 2022 of a well mineralised gold-copper porphyry system at the Limon target within the Bramaderos project in southern Ecuador.

The Limon target area is located 2.7km north-east of the Brama-Alba gold-copper deposit, which hosts a porphyry Resource of 2.7Moz AuEq (Figure 1; see ASX announcement dated 13 December 2022).

This discovery reinforces the concept of multiple gold-copper porphyry systems within the 50km<sup>2</sup> Bramaderos concession and highlights the potential for significant growth of mineral resources at higher grades.

Sunstone Managing Director Malcolm Norris said "The Limon discovery could have a potentially substantial impact on the total resource, the overall grade and the upfront development options at Bramaderos.

"These results are very exciting because they deliver ore-grade porphyry mineralisation in drilling that extends from surface over substantial widths.

"The shallow and relatively higher grades allow us to contemplate development options that may include higher grade starter pits.

"We are also now drilling some strong soil gold anomalies associated with high sulphidation style epithermal gold-copper targets at Limon (Figure 2).

"These results from Limon are highly significant to growing the resource base at Bramaderos. We have drilled a relatively high-grade porphyry gold-copper system over significant width that extends from surface and remains open. This initial intersection will be followed up over the next few months.

"Today's results significantly upgrade the prospectivity of the large Limon target to deliver additional porphyry mineralisation.

"We are delivering on our undertaking to build the gold-copper inventory towards our Exploration Target of between 3.3Mozs and 8.6Mozs AuEq. The Exploration Target is in addition to the recently announced Mineral Resource of 2.7Mozs of gold equivalent".

#### **Next Steps at Limon**

The scale of the Limon alteration system and coherency of geochemical anomalism suggests a large and/or multiple porphyry centers within and below the 1.5 x 1km area of surface alteration. On this basis exploration at Limon is progressing on 3 fronts:

- 1. Current drilling on the high sulphidation targets located in the NE portion of Limon (Figure 2). This is following up previous drilling that returned 15.4m at 0.10g/t gold, 0.42% copper, and 2.3g/t silver from 57.8m in LMDD004, and 128m at 0.18 g/t gold from 3.5m in LMDD006.
- 2. Planning for follow-up to hole LMDD010. Modelling of magnetics are suggesting a 300m plunge to a magnetic body that is likely related to the porphyry mineralisation. The magnetic body measures 100m x 100m x 300m and is connected to a larger magnetic feature at depth. Drill hole LMDD011 has been completed and intersected an intrusive breccia and marks the underside margin of the SW plunging target zone (Figure 3).
- 3. Preparation for deeper drilling based on geological interpretations of a significant porphyry target, and as follow up to previous drilling that included results such as; 14m at 0.10g/t gold, 0.20% copper 0.4ppm molybdenum, and 1.7g/t silver in LMDD002 from 879.6m; 40m at 0.10g/t gold, 0.12% copper, and 19.4ppm molybdenum from 863.5m in LMDD004; and 21.8m at 0.11g/t gold, 0.12% copper, and 3.8g/t silver from 700m in LMDD007.



The Bramaderos project straddles the Pan American highway, and is close to available hydroelectric power, supporting the economics of potential development opportunities. Ecuador sources 88% of its power from hydroelectricity and is ideally placed to participate in the global demand for clean energy sourced metals. The project is also supported by nearby commercial airports and significant cities (Loja, population 200,000) and has strong community support.

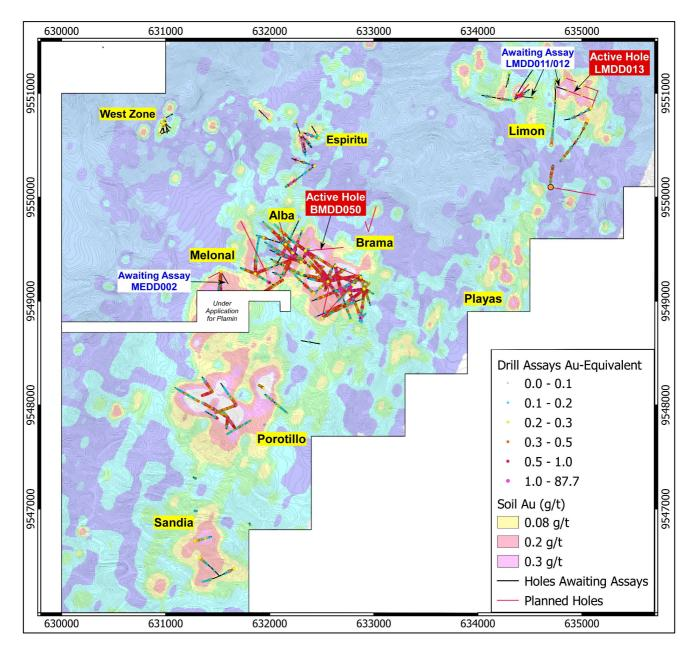
At El Palmar, drilling of the first hole on the T5 target has just been competed, and the drill rig is now being mobilised to test the Tituana epithermal prospect while we await assays from drilling at T2 and T5.



 Table 1: Summary of mineralised intersections in Limon drill holes LMDD001 to LMDD010.

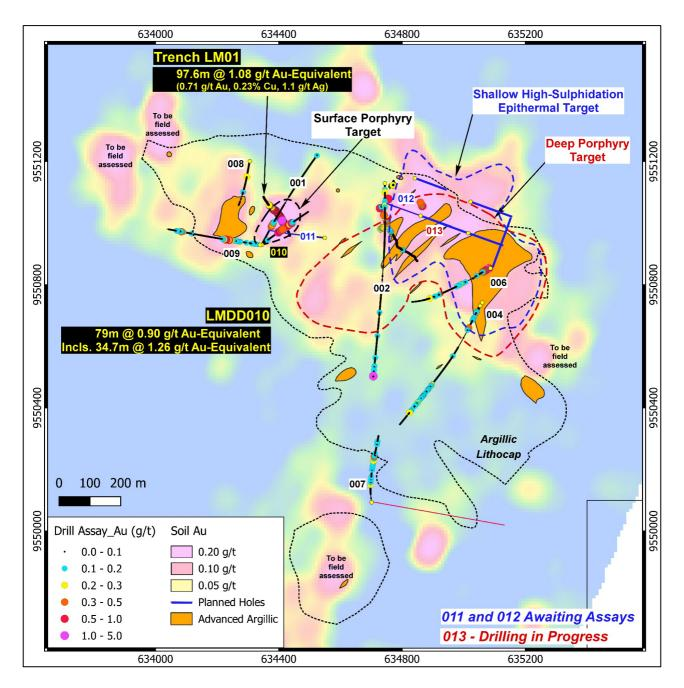
Drill Hole	EOH (m)	From (m)	To (m)	Interval (m)	AuEq (g/t)	Au (g/t)	Cu (%)	Mo (ppm)	Ag (g/t)
LMDD001	490.60	90.4	123.0	32.6	0.29	0.18	0.07	53.6	0.6
Drilled 2019		94.0	109.0	15.0	0.43	0.25	0.11	68.7	0.8
LMDD002	893.58	8.6	112.0	103.4	0.08	0.06	0.01	0.4	0.4
Drilled 2019		626.9	893.6	266.7	0.18	0.05	0.07	22.1	0.4
		835.4	893.6	58.2	0.28	0.07	0.13	36.3	0.8
		879.6	893.6	14.0	0.43	0.10	0.20	40.8	1.7
		890.4	890.6	0.2	5.48	2.15	1.88	30.5	42.9
LMDD003 (abandoned)	130.48								
LMDD004	1063.78	57.75	73.1	15.4	0.79	0.1	0.42	0.8	2.3
Drilled 2019		200.6	206	5.4	0.46	0.18	0.17	4.3	0.9
		220.5	224.0	3.5	0.27	0.14	0.08	1.5	0.9
		703.3	1063.8	360.5	0.16	0.06	0.06	16.9	0.4
		863.5	904.0	40.5	0.28	0.09	0.12	19.4	0.7
		1053.2	1054.8	1.6	0.39	0.04	0.21	3.7	0.9
LMDD005 (abandoned)	289.65								
LMDD006	1212.62	3.5	131.3	127.8	0.21	0.18	0.02	25.1	0.8
Drilled 2020									
LMDD007	1015.71	459	968	509.0	0.22	0.05	0.10	22.6	1.0
Drilled 2022		614.0	660.0	46.0	0.30	0.07	0.14	4.3	1.9
		700.0	721.8	21.8	0.34	0.11	0.12	7.6	3.8
		930.0	952.0	22.0	0.38	0.07	0.19	36.3	0.9
LMDD008	455.33	no significant	intersections						
LMDD009	414.89	100.7	109.7	9.0	0.34	0.15	0.11	0.5	1.2
Drilled 2022		138.0	171.7	33.7	0.29	0.27	0.01	1.0	1.0
LMDD010	254.72	90.0	169.0	79.0	0.90	0.52	0.19	15.5	9.4
Drilled 2022		94.0	128.7	34.7	1.26	0.77	0.24	9.1	14.1



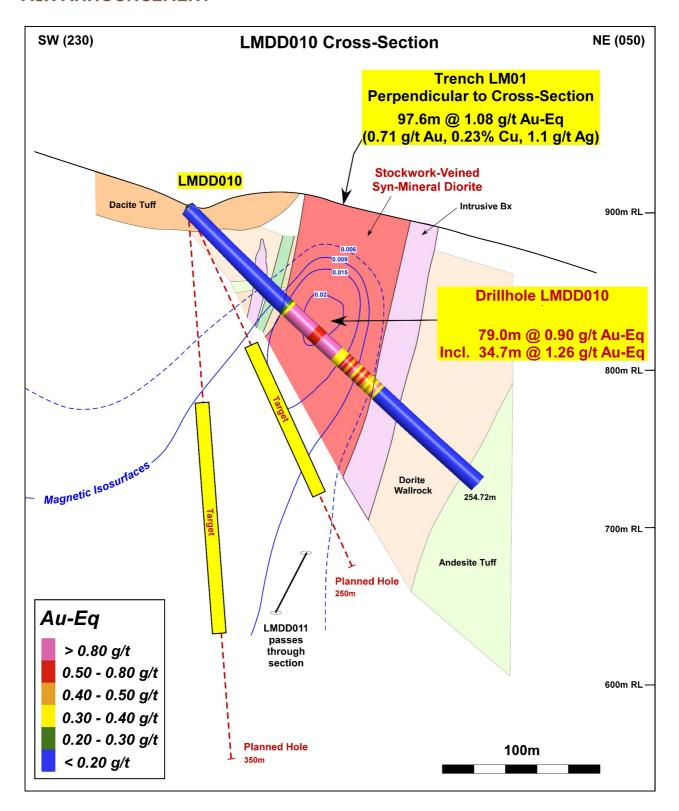


**Figure 1:** Bramaderos concession showing the location of Limon and other gold-copper porphyry targets in yellow. The background image is gold-in-soil highlighting the potential scale increase to be delivered with more drilling at Bramaderos across several porphyry centres. Drilling is now underway at Limon and Brama-Alba.





**Figure 2:** Limon drill status plan showing the status of drilling on backdrop of gold-in-soil results. Hole LMDD010 is highlighted in yellow.



**Figure 3:** LMDD010 cross section showing surface trench and other nearby drill holes and interpreted target zone based on geological and geophysical (magnetics) interpretation.





Figure 4: Location of Sunstone's Bramaderos and El Palmar projects, Ecuador.



**Table 2:** Limon drill hole location details for LMDD001 – 012. LMDD001 to 011 have been located with Differential GPS.

Drill Hole Number	Easting (PSAD56)	Northing (PSAD56)	RL (m)	Dip (degrees)	Azimuth (PSAD56 Grid) (degrees)	EOH (m)
LMDD001	634344.502	9550929.943	904.027	-44.86	31.02	490.6
LMDD002	634744.04	9551129.151	844.407	-45	178	893.58
LMDD003	635059.042	9550743.466	880.733	-68	202	130.48
LMDD004	635051.913	9550732.873	880.722	-68	202	1063.78
LMDD005	635084.329	9550854.285	901.025	-77	244	289.65
LMDD006	635085.843	9550855.193	900.928	-77	242	1212.62
LMDD007	634700.442	9550094.135	879.691	-77	350	1015.71
LMDD008	634305.673	9551202.667	868.708	-70	188	455.33
LMDD009	634340.227	9550929.673	903.721	-45	275	414.89
LMDD010	634343.957	9550930.009	903.91	-45	50	254.72
LMDD011	634547.464	9550953.48	861.726	-53	275	308.32
LMDD012	634859	9551025	882	-45	290	

For further information, please visit www.sunstonemetals.com.au

Mr Malcolm Norris Managing Director Sunstone Metals Ltd Tel: 07 3368 9888

Email: mnorris@sunstonemetals.com.au

Media:

Paul Armstrong Read Corporate +61 8 9388 1474



#### **About Sunstone Metals**

Sunstone has an advanced portfolio of exploration projects in Ecuador. The portfolio comprises:

- The Bramaderos Gold-Copper Project where Sunstone owns an 87.5% interest with TSXV listed Cornerstone Capital Resources holding 12.5% (see ASX announcement dated 10<sup>th</sup> April 2017, 28<sup>th</sup> August 2019, and 7 January 2020). The Bramaderos gold-copper project is located in Loja province, southern Ecuador, and is highly prospective for the discovery of large porphyry gold-copper systems, and high-grade epithermal gold systems. The Bramaderos concession is host to multiple fertile mineralised systems with significant discovery potential.
  - The Brama-Alba deposit, within the Bramaderos concession contains an initial Mineral Resource estimate is 156Mt at 0.53g/t AuEq for 2.7Moz gold-equivalent. In addition to this is the Bramaderos project Exploration Target of between 3.3Moz and 8.6Moz AuEq within 255 to 360Mt at a grade between 0.40 and 0.74g/t AuEq (see ASX release dated December 13, 2022)
- 2. The El Palmar Copper-Gold Project where Sunstone holds 70% of the highly prospective 800ha El Palmar gold-copper porphyry project in Ecuador. Sunstone can acquire 100% through a Staged Acquisition Agreement. A Staged Acquisition Agreement to acquire the nearby Verde Chico Project has also been signed. The El Palmar and Verde Chico gold-copper projects are located in Imbabura province, northern Ecuador, within the same geological belt that includes the giant Alpala, Tandayama-America and Llurimagua porphyry copper-gold and copper-molybdenum deposits.

### **Competent Persons Statement**

The information in this report that relates to exploration results is based upon information reviewed by Dr Bruce Rohrlach who is a Member of the Australasian Institute of Mining and Metallurgy. Dr Rohrlach is a full-time employee of Sunstone Metals Ltd and has sufficient experience which is relevant to the style of mineralisation and type of deposit under consideration and to the activity which he is undertaking to qualify as a Competent Person as defined in the 2012 Edition of the "Australasian Code for Reporting of Exploration Results, Mineral Resources and Ore Reserves". Dr Rohrlach consents to the inclusion in the report of the matters based on his information in the form and context in which it appears.

Mr Malcolm Norris, Managing Director of Sunstone Metals Ltd., has authorised this announcement to be lodged with the ASX.



# - ASX ANNOUNCEMENT -

TABLE 1 – Section 1: Sampling Techniques and Data

Criteria	JORC Code explanation	Commentary
Sampling techniques	<ul> <li>Nature and quality of sampling (e.g. cut channels, random chips, or specific specialised industry standard measurement tools appropriate to the minerals under investigation, such as downhole gamma sondes, or handheld XRF instruments, etc.). These examples should not be taken as limiting the broad meaning of sampling.</li> <li>Include reference to measures taken to ensure sample representivity and the appropriate calibration of any measurement tools or systems used.</li> </ul>	The results announced here are from diamond drilling samples. The drill core sampling was carried out using half core, generally at 1-2m intervals.  Core recovery was good, and core aligned prior to splitting.
	• Aspects of the determination of mineralisation that are Material to the Public Report. In cases where 'industry standard' work has been done this would be relatively simple (e.g. 'reverse circulation drilling was used to obtain 1 m samples from which 3 kg was pulverised to produce a 30 g charge for fire assay'). In other cases, more explanation may be required, such as where there is coarse gold that has inherent sampling problems. Unusual commodities or mineralisation types (e.g. submarine nodules) may warrant disclosure of detailed information.	Diamond drilling, rock chip and channel sampling points have been guided by geological mapping. The drill samples from Limon were dried, crushed to 70% passing 2mm, Split 1000g and pulverised to 85% passing 75microns. A 20g portion of this sample was used for multi-element analysis (IMS-230) and a 30g sample for Fire Assay Au (FAS-111).
Drilling techniques	Drill type (eg core, reverse circulation, open-hole hammer, rotary air blast, auger, Bangka, sonic, etc) and details (e.g. core diameter, triple or standard tube, depth of diamond tails, face-sampling bit or other type, whether core is oriented and if so, by what method, etc).	• Current drilling by Sunstone is diamond core drilling and has drilled to various depths up to 720m. The diamond core was drilled delivering either HTW (70.9mm) or NTW (56mm) core. Drill core is oriented using a Reflex ACT II tool for bottom of hole.
Drill sample recovery	Method of recording and assessing core and chip sample recoveries and results assessed.	Diamond core recovery data for the Limon drilling was measured for each drill run and captured in a digital logging software package. The data has been reviewed and core recovery was approximately 100% throughout.
	Measures taken to maximise sample recovery and ensure representative nature of the samples.	Core recovery at Limon was good, no extra measures were taken to maximise sample recovery.
	Whether a relationship exists between sample recovery and grade and whether sample bias may have occurred due to preferential loss/gain of fine/coarse material.	<ul> <li>No relationship between sample recovery and grade has been established.</li> </ul>
Logging	Whether core and chip samples have been geologically and geotechnically logged to a level of detail to support appropriate Mineral Resource estimation, mining studies and metallurgical studies.	Drill samples, trench samples and rock chips were logged for lithology, weathering, structure, mineralogy, mineralisation, colour, and other features. Logging and sampling were carried out according to Sunstone's internal protocols and QAQC procedures which comply with industry standards.
	Whether logging is qualitative or quantitative in nature.  Core (or costean, channel, etc.) photography.	Drill samples, and trench and rock chip samples are logged for lithology, weathering, structure, mineralogy, mineralisation, colour, and other features.
	The total length and percentage of the relevant intersections logged.	• The drill holes and trenches are logged in full, from start to finish of the excavation.
Sub-sampling techniques and sample preparation	If core, whether cut or sawn and whether quarter, half or all core taken.	• Half core was used to provide the samples that were submitted for assay. Quarter core samples were taken ~1 in every 28 samples for duplicate sampling. The remaining core is left in the core trays.
1	• If non-core, whether riffled, tube sampled, rotary split, etc. and whether sampled wet or dry.	• N/A.
	For all sample types, the nature, quality and appropriateness of the sample preparation technique.	Surface and drill core samples from Limon were sent to the LAC y Asociados Cia. Ltda. Sample Preparation Facility in Cuenca, Ecuador for sample preparation. The standard sample preparation for drill core samples (Code PRP-910) is: Drying the sample, crushing to size



# — ASX ANNOUNCEMENT —

Criteria	JORC Code explanation	Commentary
	Quality control procedures adopted for all sub-sampling stages to maximise representivity of samples.	fraction 70% <2mm and splitting the sample to a 250g portion by riffle or Boyd rotary splitter. The 250g sample is then pulverised to >85% passing 75 microns and then split into two 50g pulp samples. Then one of the pulp samples was sent to the MS Analytical Laboratory in Vancouver (Unit 1, 20120 102nd Avenue, Langley, BC V1M 4B4, Canada) for gold and base metal analysis.  • The sample preparation is carried out according to industry standard practices using highly appropriate sample preparation techniques.  • Sunstone used an industry standard QAQC programme involving Certified Reference Materials "standards" and blank samples, which were introduced in the assay batches.  • Standards (Certified Reference Materials) or analytical blanks were submitted at a rate of 1 in 28 samples. Field duplicates were also taken at a rate of approximately 1 in 28 samples.  • The check or duplicate assay results are reported along with the sample assay values in the final analysis report.
	Measures taken to ensure that the sampling is representative of the in-situ material collected, including for instance results for field duplicate/second-half sampling.	<ul> <li>For diamond core, the routine sample procedure is to always take the half/quarter core to the right of the orientation line (looking down hole) or the cut line (in cases where the orientation line was not reliable).</li> <li>Once assay results are received the results from duplicate samples are compared with the corresponding routine sample to ascertain whether the sampling is representative.</li> </ul>
	Whether sample sizes are appropriate to the grain size of the material being sampled.	• Sample sizes are considered to be appropriate for the style of sampling undertaken and the grainsize of the material, and correctly represent the style and type of mineralisation at the exploration stage.
Quality of assay data and laboratory tests	The nature, quality and appropriateness of the assaying and laboratory procedures used and whether the technique is considered partial or total.	<ul> <li>Sunstone uses a fire assay gold technique for Au assays (FAS-111) and a four acid multi element technique (IMS-230) for a suite of 48 elements. FAS-111 involves Au by Fire Assay on a 30-gram aliquot, fusion and atomic absorption spectroscopy (AAS) at trace levels. IMS-20 is considered a near total 4 acid technique using a 20g aliquot followed by multi-element analysis by ICP-AES/MS at ultra-trace levels.</li> <li>This analysis technique is considered suitable for this style of mineralisation.</li> </ul>
	<ul> <li>For geophysical tools, spectrometers, handheld XRF instruments, etc., the parameters used in determining the analysis including instrument make and model, reading times, calibrations factors applied and their derivation, etc.</li> </ul>	<ul> <li>Handheld XRF data, together with detailed geological logging, are used as a guide to areas of potential mineralisation and samples from these areas are sent for laboratory analysis as described above.</li> </ul>
	Nature of quality control procedures adopted (e.g. standards, blanks, duplicates, external laboratory checks) and whether acceptable levels of accuracy (i.e. lack of bias) and precision have been established.	<ul> <li>Standards, blanks and duplicates are inserted ~1/28 samples. The values of the standards range from low to high grade and are considered appropriate to monitor performance of values near cut-off and near the mean grade of the deposit.</li> <li>The check sampling results are monitored, and performance issues are communicated to the laboratory if necessary.</li> </ul>
	The verification of significant intersections by either independent or alternative company personnel.	Procedure checks have been completed by the Competent Person for exploration results for this announcement.



# — ASX ANNOUNCEMENT ——

Criteria	JORC Code explanation	Commentary			
Verification of	The use of twinned holes.	Twin holes have not been drilled in these areas.			
sampling and assaying	Documentation of primary data, data entry procedures, data verification, data storage (physical and electronic) protocols.	Sunstone sampling data were imported and validated using Excel.			
	Discuss any adjustment to assay data.	Assay data were not adjusted. Core loss intervals are assigned assay values of zero where present.			
Location of data points	Accuracy and quality of surveys used to locate drill holes (collar and down-hole surveys), trenches, mine workings and other locations used in Mineral Resource estimation.	Sample co-ordinates are located by GPS and for trench samples measured along the length of the trench.			
	Specification of the grid system used.	Ecuador projection parameters:			
		Parameter Value			
		Reference Ellipsoid International 1924			
		Semi Major Axis			
		Inverse Flattening (1/f)			
		Type of Projection UTM Zone -17S (Datum PSAD56)			
		Central Meridian: -81.0000			
		Latitude of Origin 0.0000			
		Scale on Central Meridian 0.9996			
		False Northing 10000000			
		False Easting 500000			
	Quality and adequacy of topographic control.	The topographic control was compared against published maps and satellite imagery and found to be good quality.			
Data spacing and distribution	Data spacing for reporting of Exploration Results.	• The drill core samples were collected from diamond drill holes from the Limon target, and with sample length generally ranging between 1.0 – 2.0m.			
alouibation	Whether the data spacing, and distribution is sufficient to establish the degree of geological and grade continuity appropriate for the Mineral Resource and Ore Reserve estimation procedure(s) and classifications applied.	The data from these samples does not contribute to any resource estimate nor implies any grade continuity.			
	Whether sample compositing has been applied.	No sample compositing was done.			
Orientation of data in relation to geological structure	Whether the orientation of sampling achieves unbiased sampling of possible structures and the extent to which this is known, considering the deposit type.	<ul> <li>Drilling orientations were appropriate for the interpreted geology providing representative samples.</li> <li>Trench orientations and rock chip locations were appropriate for the interpreted geology providing representative samples.</li> </ul>			
	• If the relationship between the drilling orientation and the orientation of key mineralised structures is considered to have introduced a sampling bias, this should be assessed and reported if material.				
Sample security	The measures taken to ensure sample security.	<ul> <li>Sunstone sampling procedures indicate individual samples were given due attention.</li> <li>Sample security was managed through sealed individual samples and sealed bags of multiple samples for secure delivery to the laboratory by permanent staff of the joint venture.</li> <li>MS Analytical is an internationally accredited laboratory that has all its internal procedures heavily scrutinised in order to maintain their accreditation. MS</li> </ul>			



Criteria	JORC Code explanation	Commentary
		Analytical is accredited to ISO/IEC 17025 2005 Accredited Methods.
Audits or reviews	The results of any audits or reviews of sampling techniques and data.	<ul> <li>Sunstone's sampling techniques and data have been audited multiple times by independent mining consultants during various project assessments. These audits have concluded that the sampling techniques and data management are to industry standards.</li> <li>All historical data has been validated to the best degree possible and migrated into a database.</li> </ul>

# **TABLE 1 – Section 2: Exploration Results**

Criteria	JORC Code explanation	Commentary
Mineral tenement and land tenure status	Type, reference name/number, location and ownership including agreements or material issues with third parties such as joint ventures, partnerships, overriding royalties, native title interests, historical sites, wilderness or national park and environmental settings.	• The Bramaderos Exploration Concession is located in the Loja Province of southern Ecuador. The concession was granted to La Plata Minerales S.A. ("PLAMIN") in January 2017. PLAMIN is a subsidiary of Sunstone Metals Ltd. The concession is subject to a Joint Venture between Cornerstone Capital Resources Inc. (12.5%) and Sunstone Metals Ltd. (87.5%). There are no declared wilderness areas or national parks within or adjoining the concession area. There are no established native title interests.
	The security of the tenure held at the time of reporting along with any known impediments to obtaining a licence to operate in the area.	The Bramaderos Exploration Concession was granted to La Plata Minerales S.A. ("PLAMIN") in January 2017. PLAMIN is now a subsidiary of Sunstone Metals Ltd. The Bramaderos Concession is subject to a Joint Venture between Sunstone Metals and Cornerstone. Sunstone has an 87.5% interest in the JV.
Exploration done by other parties	Acknowledgment and appraisal of exploration by other parties.	• The historic exploration at Bramaderos was completed by various groups over the period 1970-1984, 2001-2002 and 2004-2007. Most of the readily available historic data has been acquired and compiled into databases and a GIS project. Exploration by other parties has included stream sediment surveys, geological mapping, rock chip sampling (888 samples) and grid-based soil sampling (1324 samples), trenching and channel sampling (17 trenches), ground magnetic surveys (31 line kilometres), electrical IP surveys and diamond drilling (10426m).
Geology	Deposit type, geological setting and style of mineralisation.	The deposit style being explored for includes intrusion- related and stockwork hosted porphyry Au-Cu systems plus epithermal gold-silver-polymetallic veins. The setting at Limon is a volcanic arc setting of Cretaceous age intrusions.
Drill hole Information	A summary of all information material to the understanding of the exploration results including a tabulation of the following information for all Material drill holes:     a. easting and northing of the drill hole collar b. elevation or RL (Reduced Level – elevation above sea level in metres) of the drill hole collar c. dip and azimuth of the hole d. down hole length and interception depth e. hole length.	<ul> <li>Details of the samples discussed in this announcement are in the body of the text.</li> <li>See Figures 1-3 for the location of soil sampling and drilling activities at Limon, and nearby areas.</li> </ul>
	• If the exclusion of this information is justified on the basis that the information is not Material and this exclusion does not detract from the understanding of the report, the Competent Person should clearly	Information included in announcement.



# - ASX ANNOUNCEMENT -

Criteria	JORC Code explanation	Commentary
	explain why this is the case.	
Data aggregation methods	In reporting Exploration Results, weighting averaging techniques, maximum and/or minimum grade truncations (e.g. cutting of high grades) and cut-off grades are usually Material and should be stated.	<ul> <li>Weighted averages were calculated over reported intervals according to sample length.</li> <li>No grade cut-offs were applied.</li> </ul>
	<ul> <li>Where aggregate intercepts incorporate short lengths of high-grade results and longer lengths of low-grade results, the procedure used for such aggregation should be stated and some typical examples of such aggregations should be shown in detail.</li> </ul>	No aggregating of intervals undertaken at this stage.
	The assumptions used for any reporting of metal equivalent values should be clearly stated.	Preliminary metallurgical studies are indicating a standard grind with a flotation circuit. Stage one will recover copper and the majority of gold as a saleable concentrate. Stage two is a finer grind with a cyanide leach for gold on site. Current, overall estimated recoveries for the combined process are 86% for copper and 89% for gold.
Relationship between mineralisation	• If the geometry of the mineralisation with respect to the drill-hole angle is known, its nature should be reported.	• Figures 1-3 show the interpreted strike orientation of the mineralised lodes based on mapping and interpretation of detailed magnetic data.
widths and intercept lengths	• If it is not known and only the down hole lengths are reported, there should be a clear statement to this effect (e.g. 'down hole length, true width not known').	True widths of mineralised lodes are not known at this stage.
Diagrams	• Appropriate maps and sections (with scales) and tabulations of intercepts should be included for any significant discovery being reported. These should include, but not be limited to a plan view of drill hole collar locations and appropriate sectional views.	See Figures 1-3 for maps showing distribution of samples.
Balanced reporting	Where comprehensive reporting of all Exploration Results is not practicable, representative reporting of both low and high grades and/or widths should be practiced to avoid misleading reporting of Exploration Results.	• Figures 1-3 show the current interpretations of geology.
Other substantive exploration data	Other exploration data, if meaningful and material, should be reported) including (but not limited to): geological observations; geophysical survey results; geochemical survey results; bulk samples – size and method of treatment; metallurgical test results; bulk density, groundwater, geotechnical and rock characteristics; potential deleterious or contaminating substances.	Figures 1-3 above show various datasets that are being used to identify target areas and to guide current and future drilling.
Further work	The nature and scale of planned further work (e.g. tests for lateral extensions or depth extensions or large- scale step-out drilling).	• The planned exploration program is outlined in the announcement.
	Diagrams clearly highlighting the areas of possible extensions, including the main geological interpretations and future drilling areas, provided this information is not commercially sensitive.	See Figures 1-3 which show areas for further exploration.